

Hiking and biking map Gračanica area



A project of Hotel Gracanica in cooperation with the municipalities of Gračancia, Lipjan and Pristina, supported by PPSE, Swisscontact and SDC.

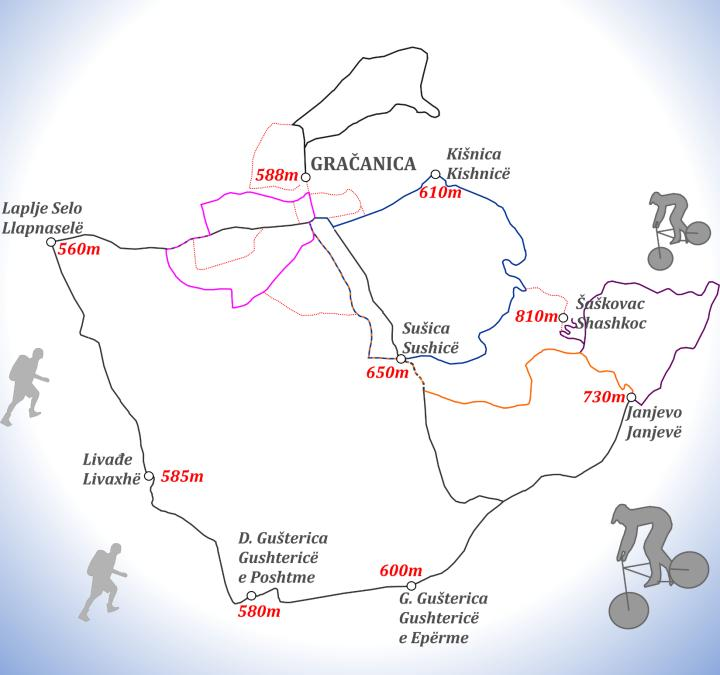
Hotel**Gračanica*****

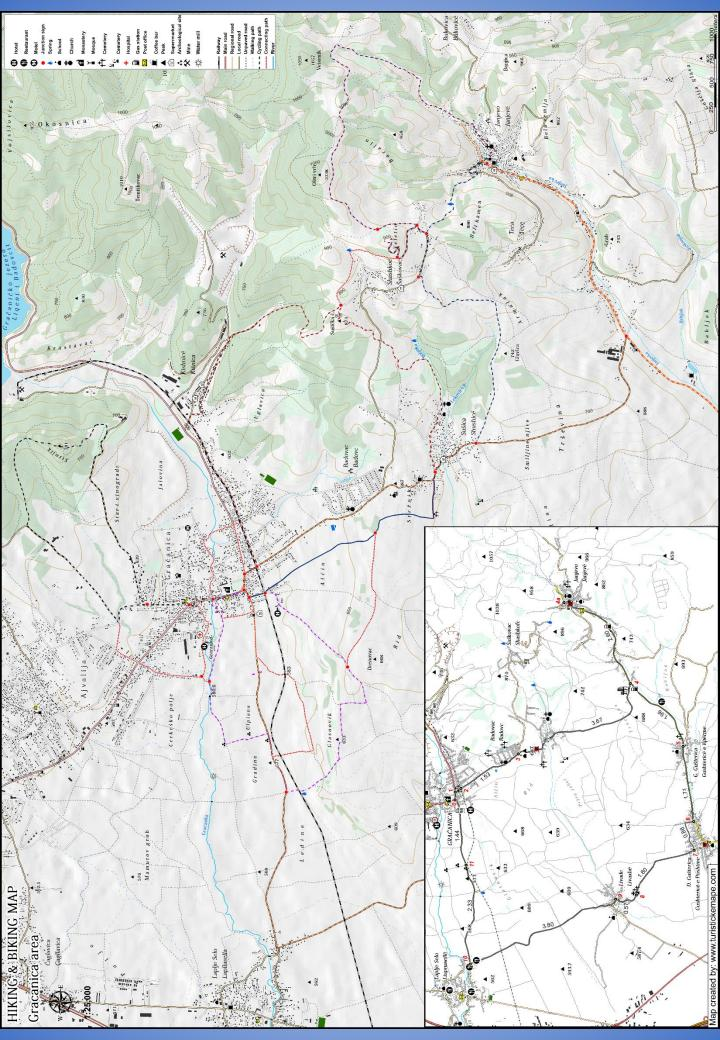


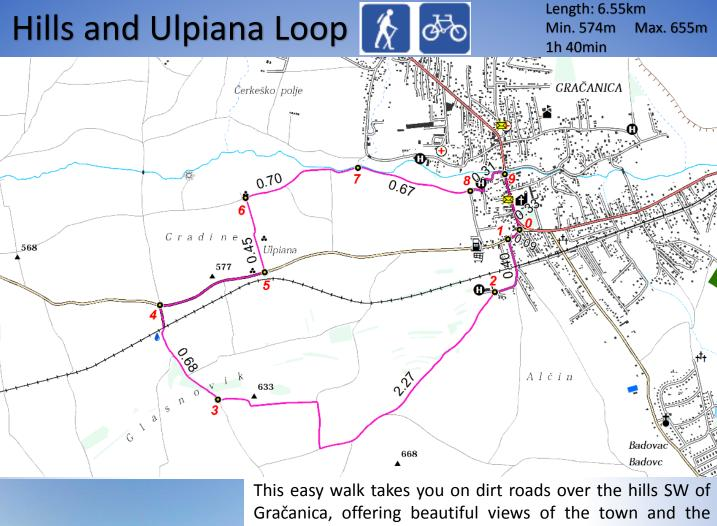




Strnjik loop, 6.32km Hills and Upiana loop, 6.55km Shashkoc loop, 10.47km Trail Gračanica - Janjevo, 7.70km Pine trail, 6.36km Five villages loop, 22.60km



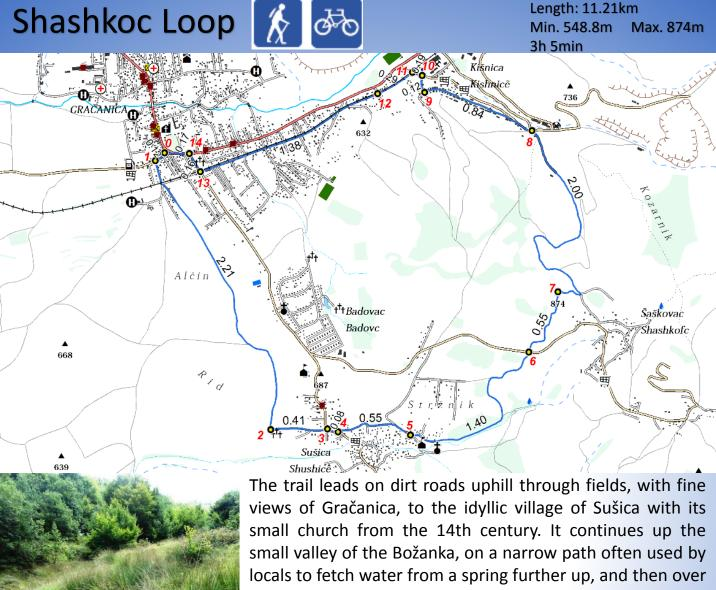






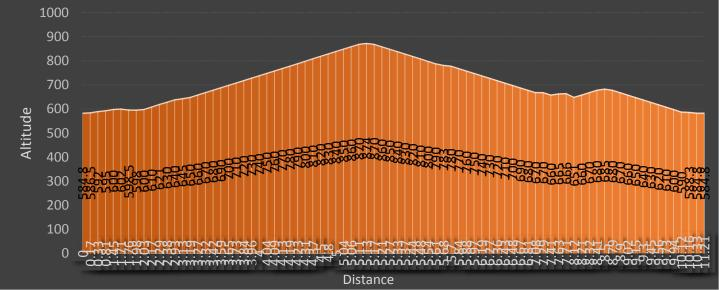
This easy walk takes you on dirt roads over the hills SW of Gračanica, offering beautiful views of the town and the Sharr Mountains. On the way back, you have the opportunity to explore the archeological excavations of the Roman town Ulpiana, and later have a drink or meal at Hotel Gracanica, "Kosovo's first and only boutique hotel" (New York Times).





small church from the 14th century. It continues up the small valley of the Božanka, on a narrow path often used by locals to fetch water from a spring further up, and then over meadows and, further on, rocks with traces of ancient mining to Sušica hill, with magnificent views of the Kosovo field and the Sharr mountain range on the border with Macedonia. Returning, the path leads through dense forests and a small valley to the Albanian mining village of Kishnica, passing the explosives magazine of the now defunct lead

and zinc mine, and then through back streets back to the starting point.





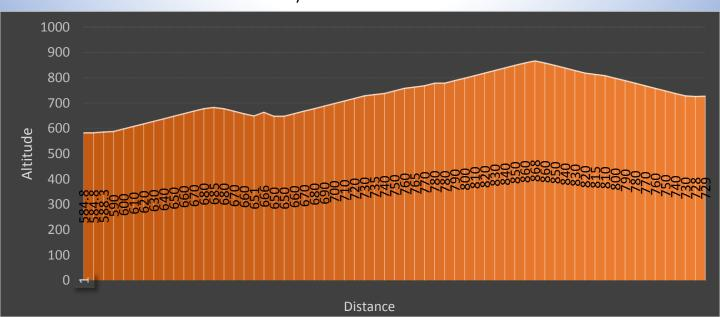
1.52

Smiljine

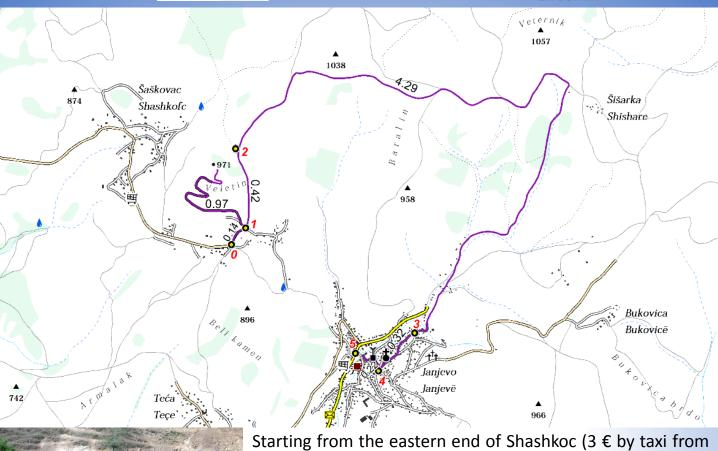
639

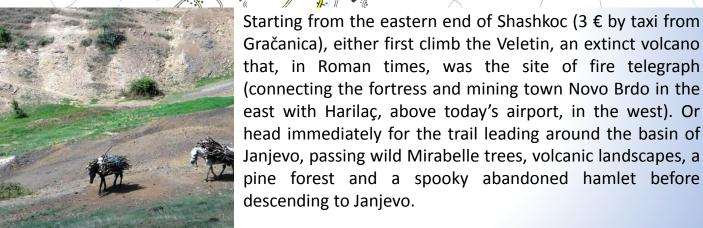
The first part of this trail is the same as the Shashkoc loop, but from Sušica the trail continues over meadows to the eastern end of the village of Shashkoc (the name derives from "Schwaben", early German inhabitants who came as miners) before descending to Janjevo. Janjevo, an old mining town, features beautiful half-timbered houses many of them now abandoned and derelict, as most of the previous Croat inhabitants left after the war -, the first post-office in Kosovo and a charming mosque from the 17th century. Return by taxi (5 € with Taxi Gračanica, tel. 049-20 80 00) or minibus.

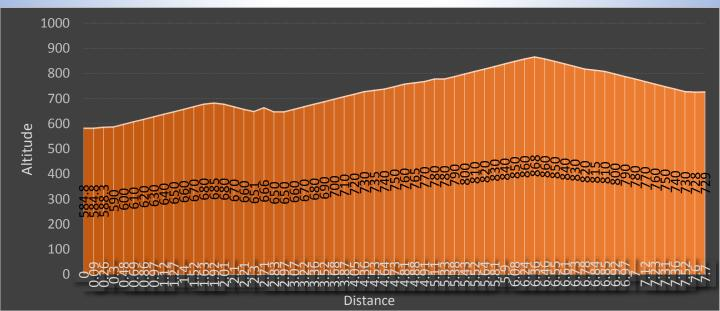
Janjevo Janjevë

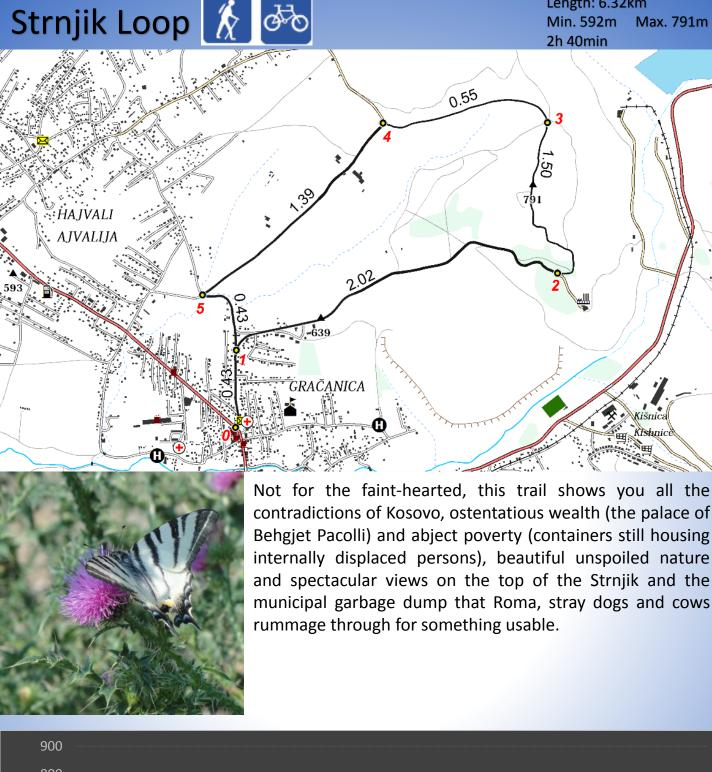


Length: 6.89km Min. 720m Max. 1000m 1h 35min

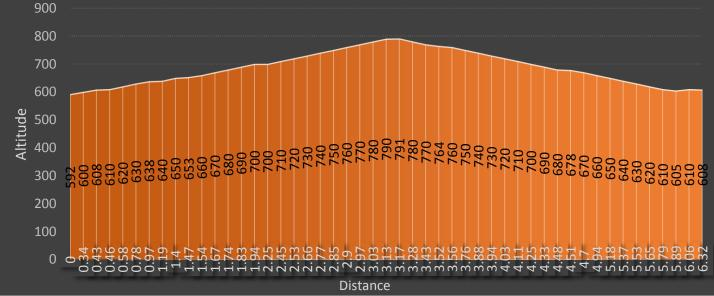








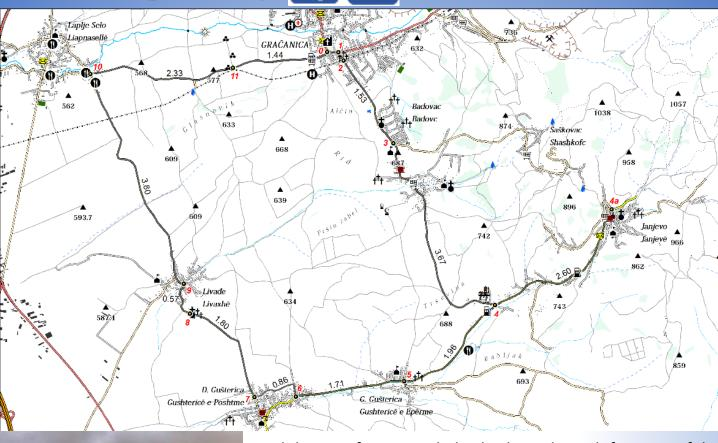
Length: 6.32km







Length: 22.76km Min. 563m Max. 690m





For bikers preferring asphalt, this loop through five peaceful villages mainly on roads with very little traffic is lovely even though one should beware of the occasional reckless driver and preferably use the sidewalk on the last stretch between Laplje Selo and Gračanica. The steepest climb is right at the start towards Šušica. Later the hills are gentler, with beautiful views and flat stretches in between. Don't be surprised when you suddenly see the Eiffel tower and a big sailing ship on a small pond: Restaurant Anija ("ship") is very popular with locals! Worthwile: a detour to Janjevo (2.6 km one way).

